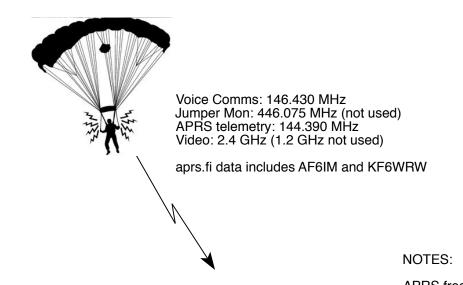
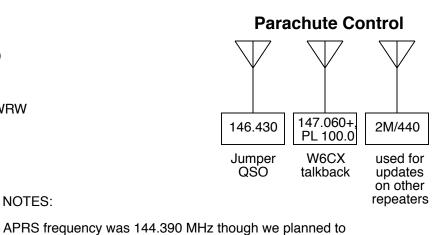
Parachute Mobile Communications Diagram

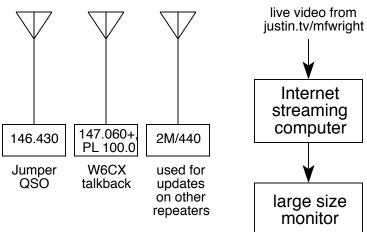
Mission 13 cocurrent with Pacificon 2012




Mt Diablo



Pacificon at Santa Clara Marriott



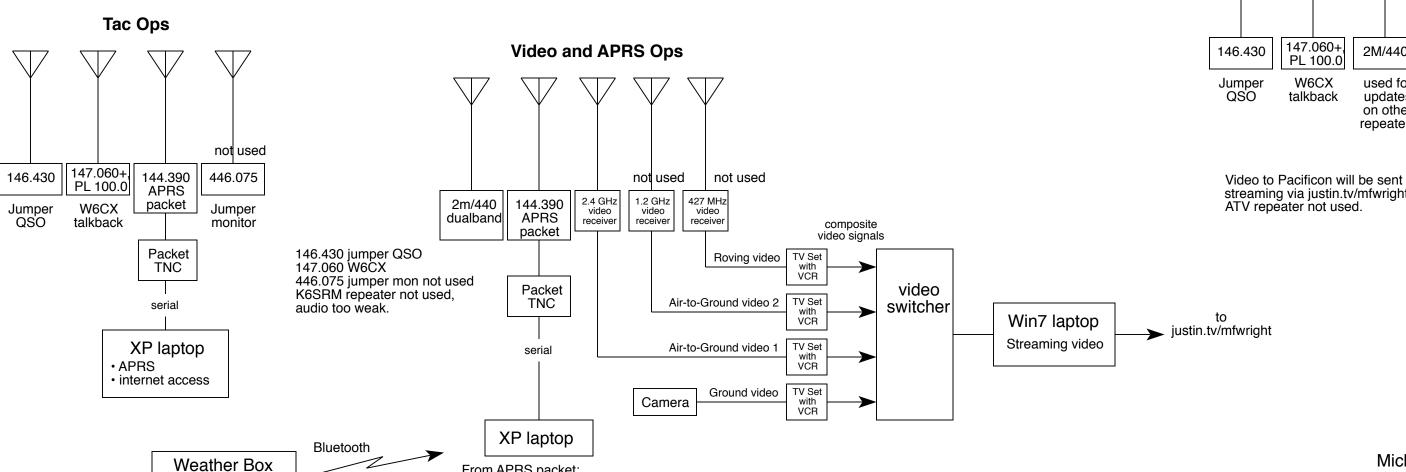


Byron Airport

Not all systems shown here were used.

No local igate station was used.

use 144.330 since jumper transmissions are more frequent.



streaming via justin.tv/mfwright

Michael Wright, K6MFW OCT 15, 2012 Rev 1 (as built)

local windspeed, wind direction, temperature, barometric pressure

From APRS packet: Jumper GPS location, HR and SpO2 From Weather Box: Local windspeed and other weather info

TV sets are Sansui brand with built-in VHS decks and composite video outputs.